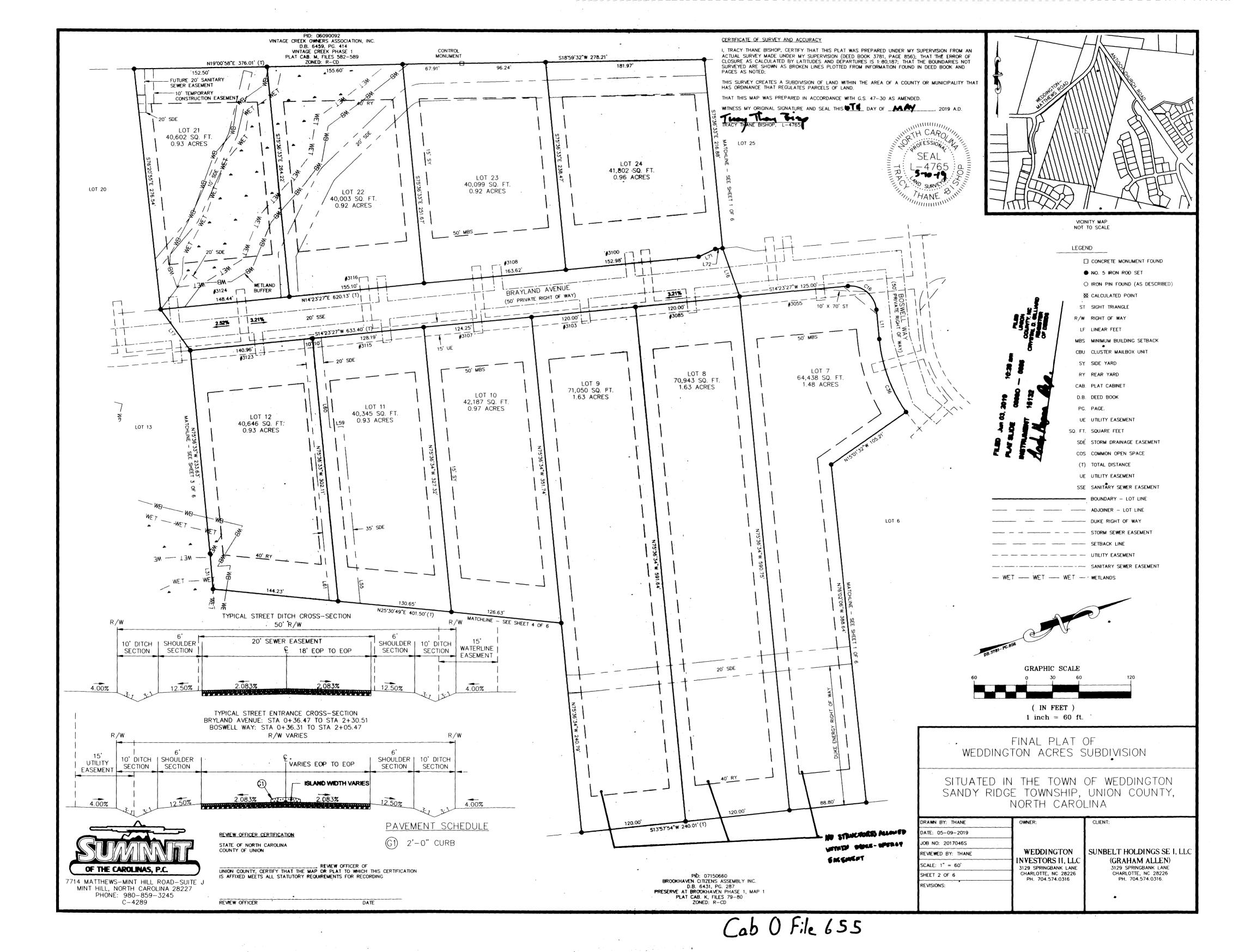
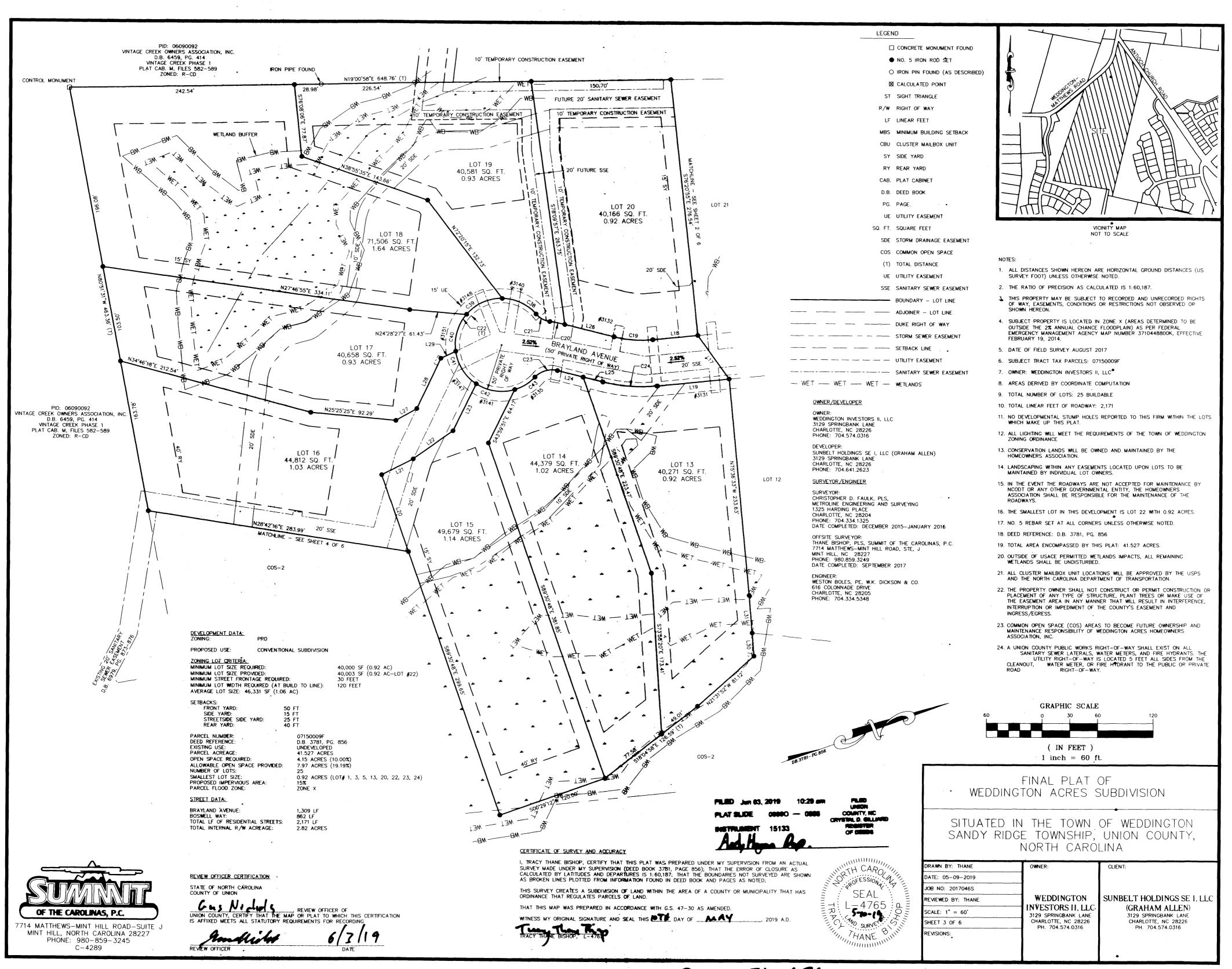


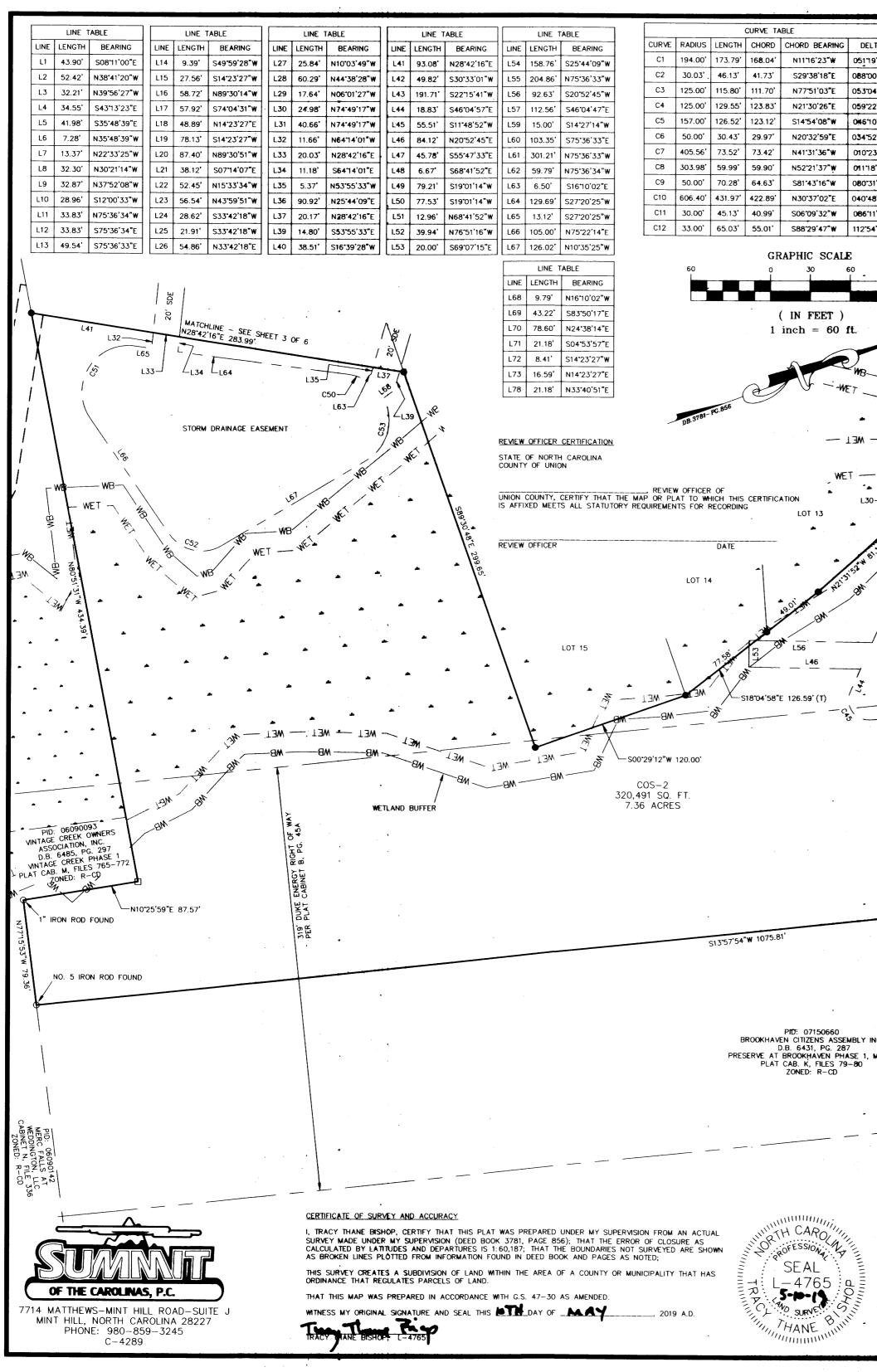
CERTIFICATE OF OWNERSHIP AND DEDICATION I HEREBY CERTIFY THAT I AM THE OWNER OF THE PROPERTY DESCRIBED HEREON, WHICH IS L'OCATED I HEREBY CERTIFY THAT I AM THE OWNER OF THE PROPERTY DESCRIBED HEREON, WHICH IS EUCATED WITHIN THE SUBDIVISION REGULATION JURISDICTION OF UNION COUNTY. THAT I HEREBY FREELY ADOPT THIS PLAN OF SUBDIVISION AND DEDICATE TO PUBLIC USE ALL AREAS SHOWN ON THIS PLAT AS STREETS, ALLEYS, WALKS, PARKS, OPEN SPACE AND EASEMENTS EXCEPT THOSE SPECIFICALLY INDICATED AS PRIVATE, AND THAT I WILL MAINTAIN ALL SUCH AREAS UNTIL THE OFFER OF DEDICATION IS ACCEPTED BY THE APPROPRIATE PUBLIC AUTHORITY, ALL PROPERTY SHOWN ON THIS PLAT AS DEDICATED FOR A PUBLIC UPER SUBDIVE AUTHORIZED BY LAW WHEN SUCH OTHER USE IS ADDROVED BY THE POARD OF USE SHALL USE AUTHORIZED BY LAW WHEN SUCH OTHER USE IS APPROVED BY THE BOARD OF COMMISSIONERS N THE PUBLIC INTERES S-M-M Rady alben - Mong Jer I. Track A. Snyder \_\_\_\_ do hereby certify that \_\_\_\_\_\_ Rendy Allen \_\_\_\_\_ personally appeared before me NO TAP : THIS DAY AND ACKNOWLEDGED THE DUE EXECUTION OF THIS CERTIFICATE. WITNESS MY HAND AND OFFICIAL SEAL THIS \_\_\_\_\_ DAY OF Sp. 13<sub>44</sub> My Commission PLANS PID: 07150009G STALLINGS INVESTORS a VVU 2023 D.B. 5762, PG. 388 VICINITY MAP NOT TO SCALE IRON PIPE FROM CENTERLINE OF TO BE DEDICATED OF AS PUBLIC RIGHT S83'50'17"E 239.28'-FOUND (TIE) N11 58'51"E 170.84 OF WAY 10' X 10' NO. 5 IRON ROD FOUND FIRE HYDRANT EASEMENT 12:5 LOT 3 40,094 SQ. FT. 0.92 ACRES 10' 35' X 35' 10- Date of the office of the #2002 #2000 15' U 20' SDE C13 (T) C32 C4 **#**2001 S'à #2003 1.86% -5.00% & 25 35' X 35' 8.0 SDE C14 (T) C33 10 % 10 NAX NAX RIGHT OF B, PAGE GRAPHIC SCALE 30 ENERGY CABINE COS-1 26,703 SQ. FT. 0.61 ACRES PLAT 4 ( IN FEET ) CENTERLINE ANTIOCH CHURCH ROAD ∕ <u>,</u>ò 1 inch = 60 ft.FINAL PLAT OF WEDDINGTON ACRES SUBDIVISION \$13'57'54"W 485.69' 39.87' (TIE) 69.03 NO. 5 IRON ROD FOUND SITUATED IN THE TOWN OF WEDDINGTON DISTANCE SANDY RIDGE TOWNSHIP, UNION COUNTY, IN STRUCTURES ALLAL WINEY DOLL BORLY NORTH CAROLINA EALONGIT. DRAWN BY: THANE OWNER: CLIENT: DATE: 05-09-2019 JOB NO: 2017046S PID: 07150660 BROOKHAYEN CITIZENS ASSEMBLY INC. D.B. 6431, PG. 287 PRESERVE AT BROOKHAVEN PHASE 1, MAP 1 PLAT CAB. K, FILES 79-80 ZONED: R-CD SUNBELT HOLDINGS SE I, LLC WEDDINGTON REVIEWED BY: THANE INVESTORS II, LLC (GRAHAM ALLEN) SCALE: 1" = 60' 3129 SPRINGBANK LANE 3129 SPRINGBANK LANE CHARLOTTE, NC 28226 PH. 704.574.0316 CHARLOTTE, NC 28226 PH. 704.574.0316 SHEET 1 OF 6 REVISIONS: Cab O File 654





Cab O File 656

. . . .



· · · · ·	· · · · · ·			CURVE TA	BLE					CURVE T	ABIF		]				/ //	
DELȚA	CURVE	RADIUS	<u> </u>	CHORD	CHORD BEARING	DELTA	CURVE	RADIUS	LENGTH	T	1	BEARING	DELTA		i f			
19'40"	C13	126.00'	88.46'	86.66'	S11*55'47"W	04013'33"	C26	194.00'	99.52'	98.43'	N00"	8'18"W	029*23'29"		/	/	/////8/	
3'00'44"	C14	175:00'	181.72'	173.66'	N21'33'50"E	059'29'40"	C27	157.00'	38.29'	38.20'	+	1'45"E	013*58'29"		/	,		
5'04'4 <b>6"</b> 0'22'5 <b>2"</b>	C16 C17	30.00 <sup>°</sup> 109.94 <sup>°</sup>	47.12' 87.10'	42.43' 84.84'	S59'23'26"W N16'44'52"W	090°00'00" 045°23'47"	C28 C29	157.00' 706.20'	88.22'	87.07'	+	3'22"W	032*11'46"		/	CTON OAD	11111111/K	
510'15"	C17	109.94 30.00'	87.10 47.15'	84.84 42.44'	N16'44 52 W N84'59'14"W	045'23'47"	C29 C30	706.20' 706.20'	211.44 <sup>'</sup> 191.87 <sup>'</sup>	+	+	9'07 <b>"</b> E	017'09'16" 015'34'00"	Ϋ́	)	DONNENS	\\ <b>\\</b> \\ <b>\</b>	
*52'3 <b>2</b> *	C19	125.00'	42.14'	41.94'	N24'02'52"E	019'18'52"	C31	126.00'	70.41'	69.50'		2'01 <b>"W</b>	032*01'06"		4		.\\\\\\ <b>\</b>	VIII
23'11"	C20	175.00'	16.36'	16.35'	S31*01'36"W	005'21'24"	C32	126.00'	18.05'	18.03'	S041	4'46 <b>"</b> E	008*12'27"	1 :		S ()////		125T
'18'29 <b>*</b>	C21	25.00'	17.27'	16.93'	N48'08'03"E	039'34'16"	C33	175.00'	165.65	159.53'	N18*	6'01 <b>"</b> E	054'14'01"			<b>////</b> \$i	は1111/ 人で	
)'31 <b>'46"</b>	C22	50.00'	239.60'	67.84'	S69*21'40"E	274*33'41"	C34	175.00'	16.07'	16.06'	+	10'51 <b>"</b> E	005*15'39"		·	$\Lambda$		11/13/
*48'52"	C23	25.00'	26.33'	25.13'	S03'31'54"W	060'20'48"	C35	109.94'	2.34'	2.34'	+	3'39"E	001'13'15"	<b></b> +	{II}	<u> </u>	IIIIY del e	11.12
5'11'31" "54'27"	C24	175.00' 1 <b>94</b> .00'	58.99' 74.27'	58.71' 73.82'	N24'02'52"E	019 <sup>•</sup> 18'52" 021•56'11"	C36 C37	175.00' 175.00'	89.85' 72.28'	88.86' 71.76'	+	0'57"E 8'34"E	029'24'58" 023'39'48"		E.	$\Lambda(1)(1)(1)(1)$		THIN
			1 /	/0.02	L59	0210011		175.00	/2.20	1.70	1 1050	0 J4 E	023 39 40		AL			
														-	ΗH	IXI		
•	120 	) ·			1 1			ALE		_				-1	HIK	ND.		$\gamma $
										<sup>10</sup> , 2019	) 70			/ (				
•							1	ym			00						TO SCALE	
· · ·	-							1 d	. 11	1813	•		CONTY				CURVE TABLE	
												-			CURVE	RADIUS LENGTH	CHORD CHORD BEARING	DELTA
$ \rightarrow $						1								-		50.00' 41.36'	40.19' S44*13'29"W	047'23'24"
	WB	7			61 50										+-	50.00' 43.85'	42.46' S04'35'39"E	050'14'52"
TET	7 9	5				1			١					-		50.00' 42.21' 50.00' 42.74'	40.97' \$53*54'16"E 41.45' N77*25'24"E	048'22'21" 048'58'20"
I.	- /						35' SDE							١	+	50.00' 43.39'	42.04' N28'04'37"E	049.43'14"
-1	No.		LOT 12											1		50.00' 26.06'	25.76' N11*42'45"W	029'51'30"
	- WB					1	LOT 11								C44	15.00' 18.80'	17.59' N10'10'20"W	071'48'58"
WET												LOT 1	D			15.00' 30.70'	25.61' \$75"17'20"₩	117'15'43"
.30	1	1	144.23	,		١										15.00' 3.64' 15.00' 2.73'	3.63' S23*36'14"W 2.73' S17*02'17"W	013.53'33" 010.26'48"
	NR /	′ \	14		L36	N2	130. 5'30'49"E	.65'			10-				+-	15.00 <sup>2.73</sup> 15.00 <sup>1</sup> 17.70 <sup>1</sup>	16.69' S21*59'20"E	010 26 48 067'36'25"
	].'						5'30'49"E	<del>4</del> 01.50'(	T) L54-	1 -		.63'				15.00' 20.27'	18.76' S64*26'27"W	077*24'34"
81.12 BM									L54-	_	÷	<b>9</b>		Ţ				
												152		L62			EGEND	
	(2)											Ň 		N LO	т9 <sup>ї</sup>			
,		,			STORM DRA	INAGE EASEMEI	NT					ارج					● NO. 5 IRON ROD S ○ IRON PIN FOUND (	
,												I	L50	55 20' SD	 DE		X CALCULATED POINT	,
/											Ŀ	48	<u>L49</u>	00			ST SIGHT TRIANGLE	
•												-7-		z			R/W RIGHT OF WAY	
												[7]		5.36 M		-	LF LINEAR FEET	
												/		34"W			MBS MINIMUM BUILDING	SETBACK
L40	C46		_									100		MATCHLINE - N75'36'34"W 240.	ň		CBU CLUSTER MAILBOX	
<b>1</b> 40		L42			L4.	3				L4	.5	- U		12.	I SEE		SY SIDE YARD	
									C47	2.							RY REAR YARD	
															SHEET 2	<i>.</i> •	CAB. PLAT CABINET	
	-														2 OF		D.B. DEED BOOK	
															<b>о</b>		PG. PAGE.	
																	UE UTILITY EASEMENT	
																SC	. FT. SQUARE FEET	
																	SDE STORM DRAINAGE E	
																	COS COMMON OPEN SPA	ACE.
																	(T) TOTAL DISTANCE	
												•					UE UTILITY EASEMENT SSE SANITARY SEWER E	ASEMENT
		. ′															BOUNDARY - LOT	
•	•																ADJOINER - LOT L	
-																- <u></u>	DUKE RIGHT OF WA	
																	STORM SEWER EAS	
																	SETBACK LINE	
		ı															UTILITY EASEMENT	
INC.	-																SANITARY SEWER E	ASEMENT
, MAP 1														١	WET	WET WET	WETLANDS	
											_ <b>Г</b>							
	•									•						PLAT		
													WEL	JUING	IUN A	ACRES S	SUBDIVISION	
		· · ·			CURVE TABLE		]				⊢	• •					·	
		CURVE	RADIUS			BEARING D	ELTA										OF. WEDDIN	
		C50	35.00'	12.24'			0.02,32							RIDG	ε τον	WNSHIP,	UNION COU	
		C51	35.00'	80.62'			1*58'11"							1	NORTH	H CARO	LINA	
		C52 C53	30.00' 35.33'	45.01' 54.01'			5*57'39" 7*36'09"					RAWN BY:	THANF		Owner:		CLIENT:	
		' C55	576.40'	410.60'			)*48'52"				-	ATE: 05-						
		C56	109.94'	87.10			5'23'47"					OB NO: 2						
	REBY C	RTIFY TH	IAT THE S	UBDIVISIO	N PLAT SHOWN H	EREON HAS PE			MPIY W.	ГН ТЫГ		eviewed e	BY: THANE				SUNBELT HOLDI	
1.00	idivision "Roved e	REGULAT BY THE W	ions of Eddingto	THE TOWN N TOWN C	OF WEDDINGTON, OUNCIL FOR REC	NORTH CAROL	INA AND	THAT T	HIS PLAT	HAS BEE	s –	CALE: 1"		-	3129 SPR	ORS II, LLC	(GRAHAM 3129 SPRINGB	ANK LANE
SUB APP	UNION	COUNTY,	NORTH C	ROLINA.			<u> </u>	ساد	2		s	HEET 4 O	- 6			TE, NC 28226. )4.574.0316	CHARLOTTE, N PH. 704.57	
SUB APP		~ / /	a	al	u)		5/2	<b>7</b> /4	/		R	evisions:						
SUB APP		THE TOWA	OF WEDD	NGION											-			-
SUB APP		CAROLIN		DINGTON			DA					• •						
SUB				DINGTON						1.0		•				÷		
SUB				DINGTON		0	DA	F.1.	<u>ر</u>	5	7	•					•	
SUB APP				DINGTON	Cal	50	DA	F.;/	c (	5'	7					<u>,</u> .	•	